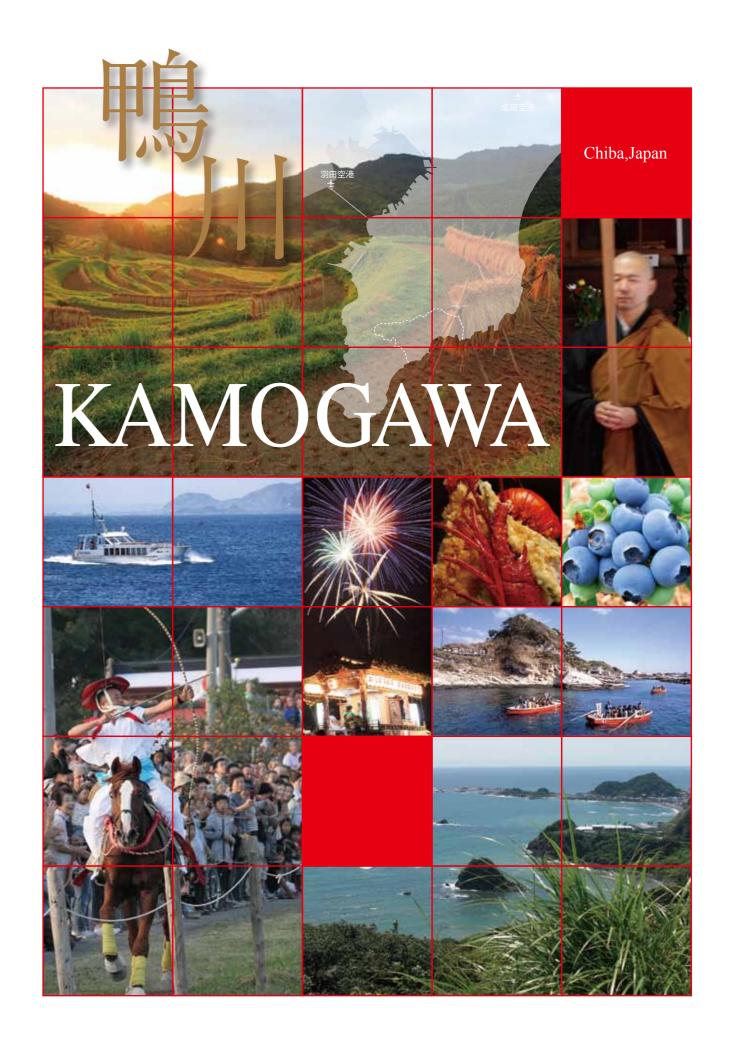


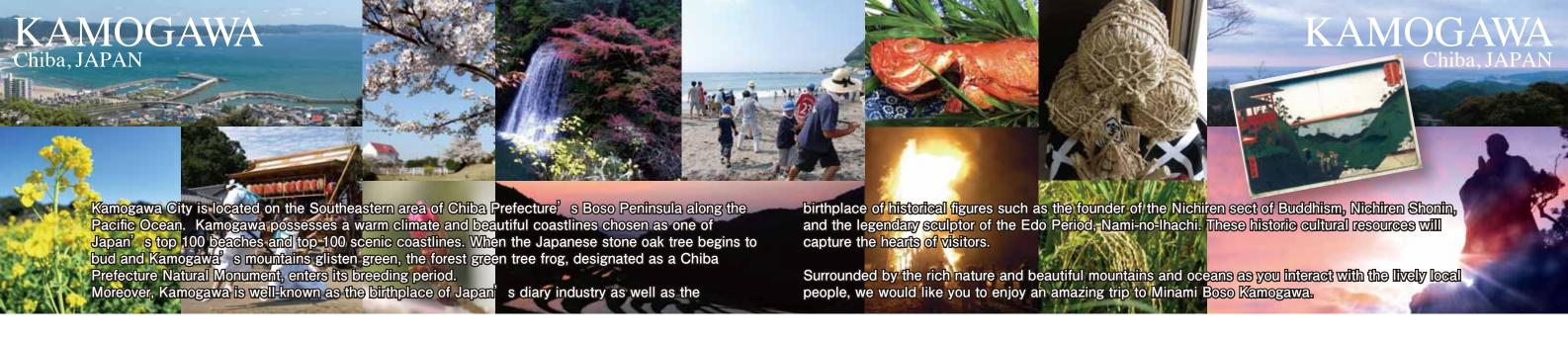
For inquiries:


Kamogawa Tourism Association tel. 04-7092-0086 Amatsu-Kominato Branch tel. 04-7095-2218 http://www.chiba-kamogawa.jp

Issued by:

The Conference for the Promotion of the Minami Boso Tourism Region
The Conference for the Promotion of the Kamogawa Tourism







Surrounded by the Pacific Ocean blessed by the Kuroshio Current and abundantly green mountains, Kamogawa is the home of all types of delicacies.

The special product of Kamogawa is "Nagasa-mai" rice. From the Edo period, it has been highly valued as high-quality sushi rice. If you're looking to enjoy Kamogawa gourmet, try the local fishermen's cuisine of Namero. If folk cuisine

sounds appealing, try the variously patterned, beautiful, and delicious Futomaki Matsuri Sushi. Please savor the superb taste of Kamogawa, where rice is everything!



Kamogawa Gourmet Tour: Oraga-don



You can enjoy this elaborate rice bowl dish topped with local products, each one unique to that establishment, in over 50 restaurants and hotels throughout Kamogawa.

Information Landscape



The Smell of the Sea and Incense of Tanjoji Amatsu-Kominato Area

The rocky shore around the Obenten/Kobenten islands stretches to over 100m during low tide, revealing one of the largest areas for seaweed production in the prefecture. The refreshing scent of the sea rising from the shore and the incense from Tanjoji's grounds earned this area a place in the Ministry for the Environment's "100 Most Fragrant Landscapes."



The Yomogi Fudo Waterfalls Amatsu-Kominato Area

If you drive 1 kilometer down a road leading away from Prefecture Route 127 in the Yomogi District, and go another 150 meters into the mountains, you will find a sanctuary tucked away in the woods. There you will find a set of waterfalls 10 meters in height and 8 meters wide. The larger waterfall is aptly named Odaki "(male waterfall") and the smaller is called Medaki "(female waterfall"). Thewaterfalls are spectacular after a downpour, especially among the fresh green of early summer and the vibrant colors of early winter. A truly amazing area amongst the autumn colors, there is a waterfall observation post and hiking path built for nature walks.



Shiraiwa Autumn Colors Amatsu-Kominato Area

Cruising down the Yoro Valley Line towards Kimitsu, the road becomes steeper as the air becomes crisp. The autumn foliage of Shiraiwa, Kamogawa' s hidden sanctuary, is best viewed between late November and December. The cliffs dyed with the lively colors of autumn are outstanding.



Shirosaki Beach's Glowing Sunsets Amatsu-Kominato Area

A gorgeous white sandy beach stretches across 300 meters near the mouth of the Shinmei River, towards the center of the Amatsu-Kominato District. A popular swimming spot for younger generations because of its dazzling sunshine and clear blue water, Shirosaki is said to be one of the best beaches in the Minami Boso region. In the evening, the white sands and blue waters of Shirosaki are bathed in a warm red tinge of the sunset, creating a different



The Town with Japan's Earliest Sunrise Amatsu-Kominato Area

Asahigamori is located at highest point of the Seichoji Temple grounds. Asahigamori's exact location has been measured at latitude 35d9m21s N, longitude 140d9m20s E, and 333.636m above sea level. According to a study on the Maritime Safety Agency Hydrographic Department Homepage, the earliest sunrise that can be seen from Asahigamori is at 6:44am, the second earliest sunrise in Japan (the first



Maebara-Yokosuka Beach (one of Japan's 100 MostBeautiful Beaches) Central Kamogawa Area

In the summer, beachgoers flock to Maebara-Yokosuka Beach, Kamogawa' s largest beach. The "Seaside Promenade," which runs parallel to the beach, is a popular course for morning and evening



Futomi Fishing Village

where the residents live by supporting each other.

Futomi Area A tiny fishing port is surrounded by folk homes lined side by side. Experience a lifestyle that can only be found at a small fishing village



Seasonal Information



Strawberry Picking (January – early May)Flower Picking (January – late April)Cherry Blossom Viewing (late March – early April)



Summer

Swimming Beaches (mid-July mid-August) Each of the 5 designated swimming beaches located throughout Kamogawa have their own characteristics, and can be enjoyed in many different ways.



Autumn

Fall Foliage Viewing (late November – early December)

A 20 minute drive by car from the Amatsu District, the hidden sanctuary Yomogi is located on the border of Kimitsu City. The fall leaves here in late autumn make for a wonderful sight. The vivid foliage stretching out over the white stone bluffs next to the river are a must-see.

Sightseeing

Four Courses to Enjoy Kamogawa

KAMOGAWA Chiba, JAPAN

Please take your time enjoying the Kamogawa's rich nature by exploring the distinct characteristics of each area of the city.





Kamogawa' s Popular Tourist Spot A T

○From JR Awa-Kamogawa Station

Kamogawa Sea World

5 minutes by car, 30 minutes by foot. OKamogawa Sea World (Length of stay:

Kamogawa Sea World is Kamogawa's most popular tourist spot. You can view killer whales, dolphins, and other aquatic animal shows. Sea World also features outstanding aquarium facilities.

Recommended mode of transportation: Kamogawa Sea World free shuttle bus (2-3 buses every hour)

Post officeGas stationCommunity center

Kamogawa city sport facility

A Touch of History Kominato Course

OFrom JR Awa-Kamogawa Station

| 20 minutes by car. You can also take the train to Awa-Kominato Station. The Kominato area is a 20 minute walk from the station.

OKominato Area

Kominato is the birthplace of Nichiren Shonin, the founder of the Nichiren sect of Buddhism. The area is dotted with shrines and temples related to Nichiren.

Among those temples and shrines Tanjoji Temple stands out as the main attraction.

- Tai no Ura Sightseeing Boat (Riding time: 30 minutes)
- Tanjoji Temple (Length of stay: 30 minutes-1 hour)

Recommended mode of transportation: Local bus (1 bus every hour) 480 yen one-way

Enjoying Farm Town Scenery Nagasa Course

OFrom JR Awa Kamogawa Station 20 minutes by car

ONagasa Area

Kamogawa' s rice producing capital. The Nagasa area, where rice paddies stretch for as far as you can see, is a brilliant scene of vivid green after the rice planting in April and May. In August, you can enjoy the beauty of the rice ears glowing gold.

- Minnami no Sato (Length of stay: 1 hour + 1 more hour if staying for lunch)
- 10 minutes by car.
- Oyama Senmaida (Length of stay: 30 minutes-1 hour)
- 10 minutes by car, or 30 minutes by foot (one-way).
- Oyama Fudoson Temple (Length of stay: 30 minutes-1 hour)

Recommended mode of transportation: Charter Taxi (3 hours/4 passengers: 16440 yen; 3 hours/9 passengers 19320 yen)

Enjoy the Scenery of a Fishing Village · Futomi Course

○ From JR Awa-Kamogawa Station

15 minutes by car. You can also take a train to JR Futomi Station, and walk 10 minutes to the tourism area.

O Futomi Area

You can enjoy a stroll along the Futomi seashore. Feeling the lifestyle of the locals as you gaze out upon the fishing port and seashore is particularly relaxing.

- Futomi Flower & Surf Fishing Center (Length of stay: 1 hour)
- Niemonjima Island (Designated as a Chiba Prefectural Site of Scenic Beauty) (Length of stay: 1 hour)

Recommended mode of transportation: Local bus (1-2 buses each hour) 270 yen one-way

Access Information

Since Kamogawa stretches wide from east to west, we recommend researching transportation before your arrival. Above anything else we recommend enjoying the trip by taking a nice drive and view from the car window. (emergency dept. ph04(7099)2211)

Recommended Information

Kamogawa is a beautiful city, rich with nature. It is journey filled with walks in the countryside and charm. If you plan on traveling to Kamogawa, we recommend wearing comfortable clothes. An effortless, carefree trip fits the style of Kamogawa.

Just In Case

Kamogawa City is home to one of Japan's top level hospitals, Kameda General Hospital. Carefully selected doctors from Japan and broad as well as an emergency building are available, so please feel rest assured that you will receive the best care in case of an emergency. Also, resident multilingual staff is on call.

[emergency dept. ph 04(7099)2211]

KAMOGAWA Chiba, JAPAN

Kamogawa City Map





Chosen as one of Japan's Top 100 Rice Paddies, Oyama's 375 rice paddies stacked up and curving around the mountainside represent the very image of Japan. In the fall, there is a special event where the paddies are lit with candles at night.



A historic temple located on a mountain, where you can look down over Nagasa Valley all the way to the Pacific Ocean. The two carvings of dragons found within the temple were created by the great carver Ihachi during the Edo Period. You can enjoy a deeper look into history by touring the temple with a volunteer guide (Japanese language tours available only).

bing Center

Enjoy over 2,000 different types of flowers that bloom throughout the facilities, including the flower clock and flower beds, an all weather greenhouse, as well as the fishing pond. This facility is open all year

Futomi Area



Niemonjima is a Chiba Prefecture Designated Place of Scenic Beauty, privately owned by Niemon Hirano. Cross over to the island on a rowboat. On the island, you can tour a Japanese house that is over 300 years old, observe wildlife native to the island, and Around the time Holy Priest Nichiren was born, countless schools of sea breams, which are deep water fish, were spotted off the shore of Tai-no-Ura. There were so many fish that the villagers were left astounded. This phenomenon is known as one of the "three prophecies" that occurred at Holy Priest Nichiren's birth. The sea breams of Tai-no-Ura are thought to be sacred and continue to be carefully protected by the local residents to this day. You can catch close up views of the sea breams by taking a ride on the pleasure boats cruising around Tai-no-Ura. It takes about 30 minutes to cruise around this designated natural heritage area.



Tanjoji Temple was constructed to commemorate the birthplace of Holy Priest Nichiren. It also serves as the head temple for the Nichiren sect of Buddhism. It is that "three prophecies" occurred when Nichiren was born, a spring opened up quite suddenly in the garden, lotus flowers bloomed suddenly near the shore, and an infinite number of schools of sea bream appeared suddenly off the shore.



Seichoji Temple, a sacred ground surrounded by thousand-year old cedars, boasts a rich 1200 year history. Asahigamori refers to the highest point within the temple grounds. Some theories say that you can see the earliest sunrise in the Eastern Kanto region from Asahigamori. Perhaps it is not a simple coincidence that Holy Priest Nichiren is rumored to have climbed to the top of the mountain and achieved his enlightenment as he faced the sunrise he saw from there. The temple was originally constructed as Tendai sect temple, then affiliated with the Shingon sect before becoming a part of the Nichiren sect in 1949.



Amatsu Shinmei Shrine enshrines the Seven Gods, including the Amaterasu-Omikami (the Sun Goddess), Toyouke-Omikami (goddess of agriculture and industry), Ebisu (god of fishermen and fortune), and Ohoyamatsumi (god of the mountains, sea, and war). Shinmei Shrine is also known as the Ise Shrine of the Boshu region. The Marubachisha tree (also called Nanjamonja tree) can be found on the temple grounds and is a Prefecturally Designated National Monument.